

Area Planning Sub-Committee

20/0173/FUL Electricity Sub Station, Windmill Lane

Existing sub-station from south

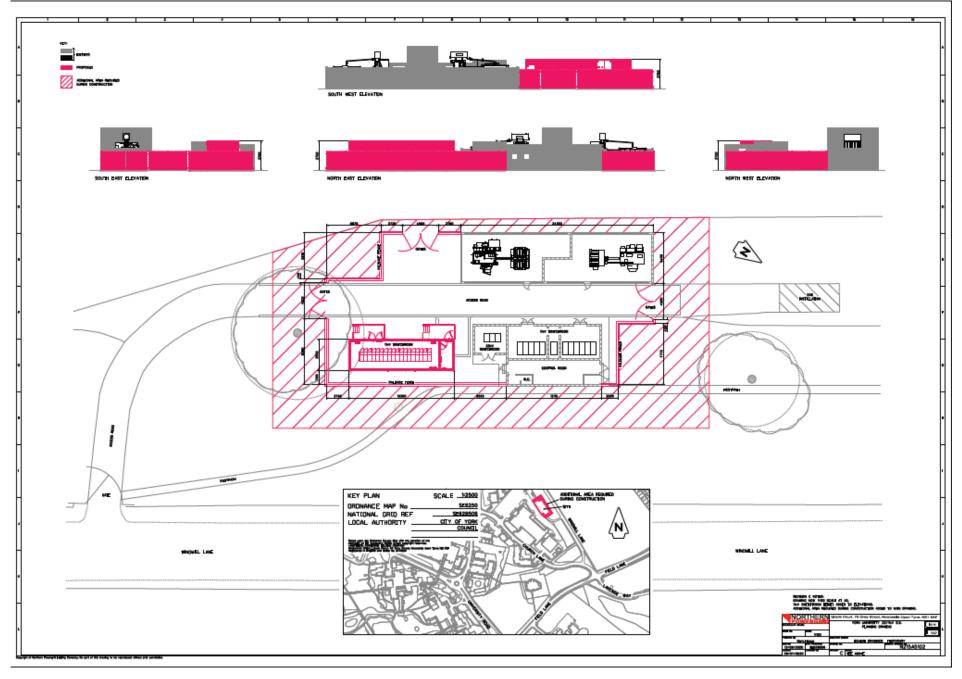


Existing sub-station from north

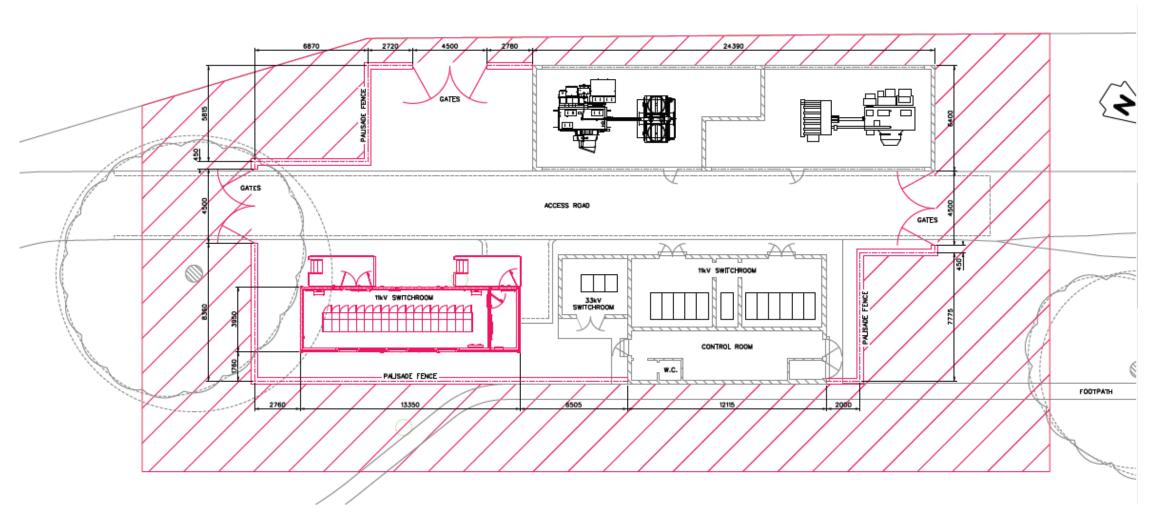


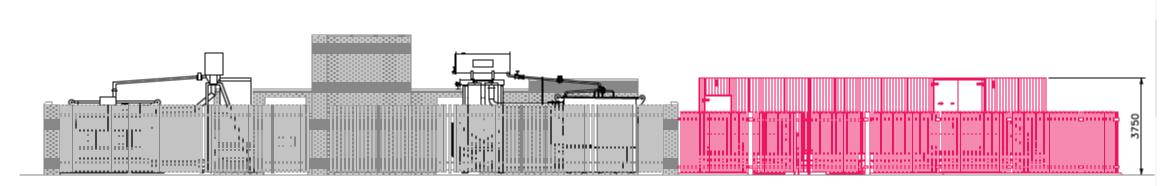
Sub-station access on Windmill Lane looking north



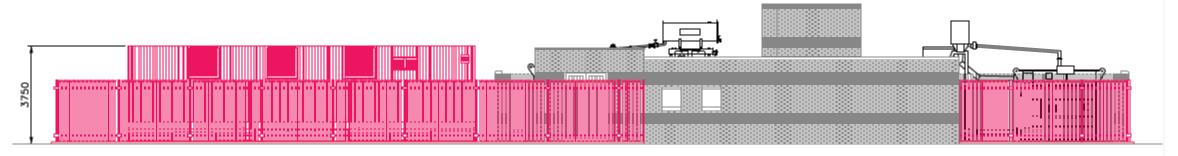


Detail from Site Plan (new sub station bottom left)

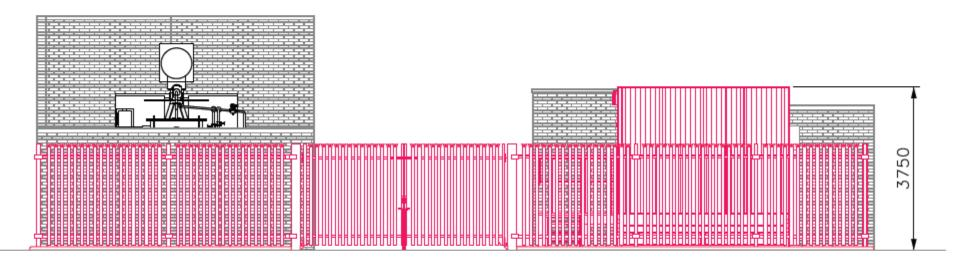




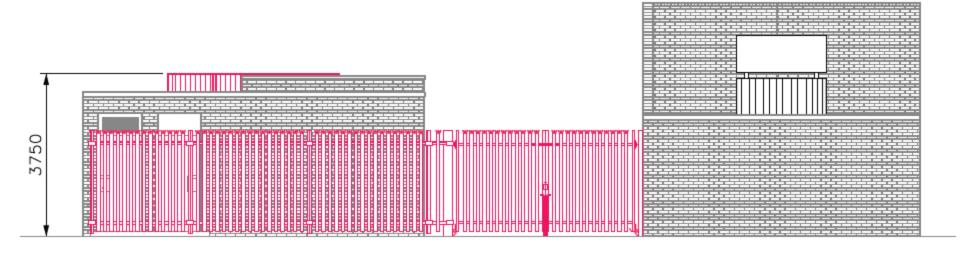
SOUTH WEST ELEVATION



NORTH EAST ELEVATION



SOUTH EAST ELEVATION



NORTH WEST ELEVATION

Site plan with route with temporary Public Right of Way

